### **Table of Contents**

- Introduction
- · State of Play
  - Coordination
  - Functioning and coordination of the infrastructure
  - Usage of the infrastructure for spatial information
  - Data Sharing Arrangements
  - Costs and Benefits
- · Key Facts and Figures.
  - Monitoring Indicators

### Introduction

The INSPIRE Directive sets the minimum conditions for interoperable sharing and exchange of spatial data across Europe as part of a larger European Interoperability Framework and the e-Government Action Plan that contributes to the Digital Single Market Agenda. Article 21 of INSPIRE Directive defines the basic principles for monitoring and reporting. More detailed implementing rules regarding INSPIRE monitoring and reporting have been adopted as Commission Implementing Decision (EU) 2019/1372 on the 19th August 2019.

This country fiche highlights the progress in the various areas of INSPIRE implementation. It includes information on monitoring 2019 acquired in December 2019 and Member States update.

### State Of Play

A high-level view on the governance, use and impact of the INSPIRE Directive in Germany. More detailed information is available on the INSPIRE knowledge base.

### Coordination

### National Contact Point

Name of Public Authority: Lenkungsgremium GDI-DE (Steering Committee)

Contact Email: Click to email

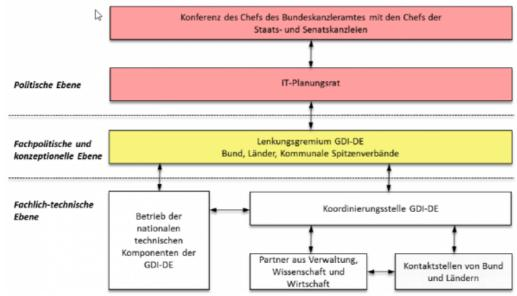
National INSPIRE Website: https://www.geoportal.de/EN/GDI-DE/INSPIRE/inspire.html?lang=en

MIG Contacts: Contact Person: Markus Meinert

Email: markus.meinert@bmu.bund.de Contact Person: Eckart Brauer Email: eckart.brauer@bmi.bund.de

MIG T Contacts: Contact Person: Daniela Hogrebe

Email: daniela.hogrebe@bkg.bund.de
Contact Person: Andreas von Doemming
Email: Andreas.vonDoemming@bkg.bund.de



# **Coordination Structure & Progress:**

## • National Contact point

Name of the public authority	Lenkungsgremium GDI-DE (Steering Committee)
Contact information:	
	Lenkungsgremium GDI-DE – Vorsitz 2019/2020
	Rolf-Werner Welzel
	Agency for Geoinformation and Surveying
	Managing Director
	Neuenfelder Straße 19
	21109 Hamburg
Mailing address	Germany
Mailing address	
	Koordinierungsstelle GDI-DE
	Dr. Anja Hopfstock
	Federal Agency for Cartography and Geodesy
	Richard-Strauss-Allee 11
	60598 Frankfurt am Main
	Germany
Telephone number	+49 40 428 26 - 5050
Telefax number	
Email address	Vorsitz-LG@gdi-de.org
Organisation's website URL	https://www.gdi-de.org
Contact person	Rolf-Werner Welzel
Telephone number	+49 40 428 26 - 5050
Email address	rolf-werner.welzel@gv.hamburg.de
Contact person - substitute	Dr. Anja Hopfstock

Telephone number	+49 69 6333-300
Email address	anja.hopfstock@bkg.bund.de mail@gdi-de.org

#### Coordination Structure

- Germany's spatial data infrastructure (GDI-DE) is coordinated jointly by the federal level, the federal states and municipalities. Its central bodies are:
  - the steering committee (Lenkungsgremium GDI-DE)
  - the coordination office (Koordinierungsstelle GDI-DE) and
  - the Federal Agency for Cartography and Geodesy (Bundesamt für Kartographie und Geodäsie, BKG), which operates the national technical components of the GDI-DE (the geodata catalogue, geoportal, registry and validation tools).
- Cooperation with the private sector is ensured by regular meetings of an advisory board consisting of representatives of business associations, among others.
- Cooperation with the scientific sector is ensured by participation of GDI-DE in the setup of a (new) national research data infrastructure.
- Scientific representatives are also represented in the steering committee as observers.
- On request of the conference of environmental ministers (Umweltministerkonferenz, UMK), a working group of the steering committee aims to:
  - contribute the view point of the UMK working groups to the further development of the GDI-DE
  - coordinate the further development of INSPIRE and other environmental thematic legislation.
- The chairman of the steering committee meets with representatives of the relevant conferences of ministers twice a year to facilitate domain-specific communication.

### Progress

- The structures already established in 2013 have proven to be successful and will be continued based on the administrative arrangement between the federal state (Bund) and the Länder for the creation and operation of the GDI-DE.
- In addition, cooperation was intensified by the above mentioned meetings with representatives of the conferences of ministers.
- The integration into "Maintenance and Implementation Framework" has established a closer cooperation with other Member States.
- The cooperation between different administrations has been improved through the creation of a web-based collaboration platform.

### Functioning and coordination of the infrastructure

- INSPIRE is embedded in the National Spatial Data Strategy (Nationale Geoinformations-Strategie, NGIS) adopted by the
  steering committee GDI-DE in 2015 and acknowledged as an important addition to the National E-Government Strategy.
  The strategy shall ensure that spatial information can be effectively used for all spatially relevant decision making
  processes, including to serve local and national interests. The strategy identifies key principles such as 1. Supply of high
  quality basic spatial data, 2. Foster the multiple use of spatial data and 3. Promote innovations in spatial data
  management.
- The coordination of the infrastructure has been further improved through
  - intensified discussions with the GI industry, the coordination body of municipalities and thematic conferences of ministries;
  - new working groups on SDIs/INSPIRE under the thematic conferences of ministries;
  - a growing number of workshops with INSPIRE points of contact.
- To facilitate data and service sharing and use, a joint architecture concept has been developed, based on the INSPIRE Directive, Implementing Rules and Technical Guidance documents. National technical components of the GDI-DE include a geodata catalogue (Geodatenkatalog.de), geoportal (Geoportal.de), registry (GDI-DE Registry) and validation tools (GDI-DE Testsuite).

## Usage of the infrastructure for spatial information

- Both public administrations and the private sector are still not widely using the INSPIRE infrastructure to access and use spatial data, mainly because their public tasks are at the local or regional level. But the importance of a (regional or national) spatial data infrastructure is constantly increasing. More and more processes are based on this kind of data platform.
- The documentation of spatial data sets and services through metadata has however made people more aware of the spatial data available in public administration and has thus improved data sharing and use through conventional methods or OGC services. It has also led to an increase in data being made available in digital form.

- In the light of recital 6 and 27 of the INSPIRE Directive and to improve domain-specific access and transparency on INSPIRE-datasets, the responsible administrations in some thematic domains have agreed on providing national data on a national level, e.g.
  - in the water domain, the Federal Institute for Hydrography (BfG) provides data for the Flood Directive, Water Framework Directive, Bathing Water Directive and Marine Strategy Framework Directive (http://geoportal.bafg.de/INSPIRETabelle/)
  - in the geology domain, the Federal Institute for Geosciences and Natural Ressources (BGR) and the state geological surveys have agreed that the INSPIRE-transformation of the German borehole data will be carried out by BGR for 14 of the 16 German states
  - in the air quality domain, the Federal Environmental Agency (UBA) was mandated by the federal states to provide data asked for in the Air Quality Directive and
  - in the soil domain, the Federal Environmental Agency (UBA) was mandated by the federal states to provide data of the permant soil observation.
- Some public administrations, in particular at the local level, are still struggling with implementing INSPIRE themselves, due to the perceived complexity of the INSPIRE rules and the related standards and technologies.
- In addition, there are currently still few products on the market that allow the processing of INSPIRE-conformant data, and such functionalities are only rarely required by users. There are therefore only few application examples that go beyond the state of a pilot study.
- Data sets provided in legacy data models via INSPIRE-conformant network services published in regional, state and national geoportals, on the other hand, are often widely used.

### Data sharing arrangements

- Individual, bi- or multi-lateral data sharing agreements are increasingly being replaced by generic, legally based conditions
  for the access to public sector data. This is reflected in an increasing number of legislation on eGovernment, Open Data
  and transparency.
- According to federal laws, environmental (UIG) and particular spatial data (GeoZG) are publicly available and, for federal data, free of charge.
- Selected spatial reference data of the federal states are provided (against payment) through a common national access point.
- The main barrier for data sharing and use are not the existing data sharing arrangements, but rather the INSPIRE data
  models, some of which are perceived as too simple and some as too complex and not fitting the user requirements, as
  well as the lack of tools for using INSPIRE conformant data.

### Costs and benefits

- After initially high investment in the creation and operation of the national INSPIRE infrastructure, the costs for the
  operation of the national technical components have been kept stable at a high level for 2016 to 2018. This does not
  consider the costs for the creation of the increasing number of INSPIRE compliant data and services by the relevant data
  providers.
- A reliable evaluation of the cost-benefit ratio will only become possible, when INSPIRE compliant data and services are more widely available and used.

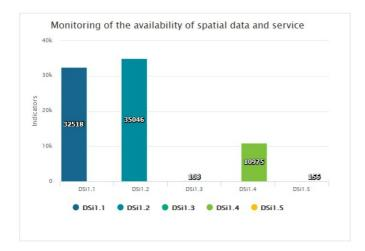
Key facts and figures

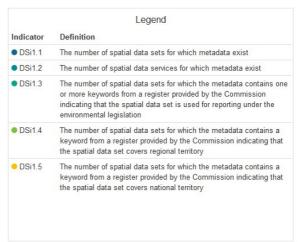


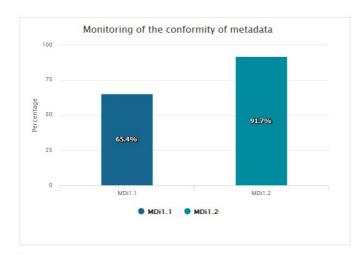
Indicators in support of Commission Decision (EU) 2019/1372 implementing Directive 2007/2/EC (INSPIRE) as regards to monitoring and reporting

Graphs generated with data taken from: https://inspire-geoportal.ec.europa.eu/mr2019\_details.html?country=de

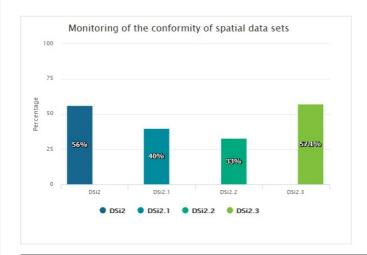
The date of harvest metadata: 10/01/2020



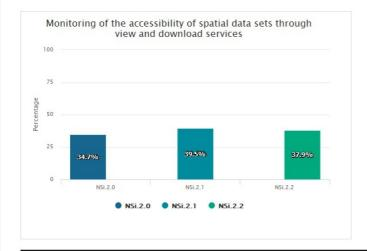




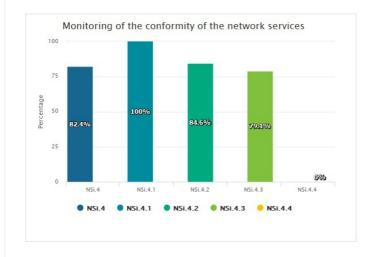
Legend		
Indicator	Definition	
● MDi1.1	Percentage of metadata for spatial data sets conformant with Commission Regulation (EC) No 1205/2008 as regards metadata	
● MDi1.2	Percentage of metadata for spatial data services conformant with Commission Regulation (EC) No 1205/2008 as regards metadata	



Legend		
Definition		
Percentage of spatial data sets that are in conformity with Commission Regulation (EU) No 1089/2010 as regards interoperability of spatial data sets		
Percentage of spatial data sets, corresponding to the themes listed in Annex I, that are in conformity with Commission Regulation (EU) No 1089/2010 as regards interoperability of spatial data sets		
Percentage of spatial data sets, corresponding to the themes listed in Annex II, that are in conformity with Commission Regulation (EU) No 1089/2010 as regards interoperability of spatial data sets		
Percentage of spatial data sets, corresponding to the themes listed in Annex III, that are in conformity with Commission Regulation (EU) No 1089/2010 as regards interoperability of spatial data sets		



Legend			
Indicator	Definition		
● NSi.2.0	The Percentage of spatial data sets that are accessible through view and the download services		
● NSi.2.1	The Percentage of spatial data sets that are accessible through view services		
• NSi.2.2	The Percentage of spatial data sets that are accessible through download services		



Legend		
Indicator	Definition	
NSi.4	Percentage of the network services that are in conformity with Commission Regulation (EC) No 976/2009 as regards the Network Services	
● NSi.4.1	Percentage of the discovery services that are in conformity with Commission Regulation (EC) No 976/2009 as regards the Network Services	
● NSi.4.2	Percentage of the view services that are in conformity with Commission Regulation (EC) No 976/2009 as regards the Network Services	
NSi.4.3	Percentage of the download services that are in conformity with Commission Regulation (EC) No 976/2009 as regards the Network Services	
NSi.4.4	Percentage of the transformation services that are in conformity with Commission Regulation (EC) No 976/2009 as regards the Network Services	